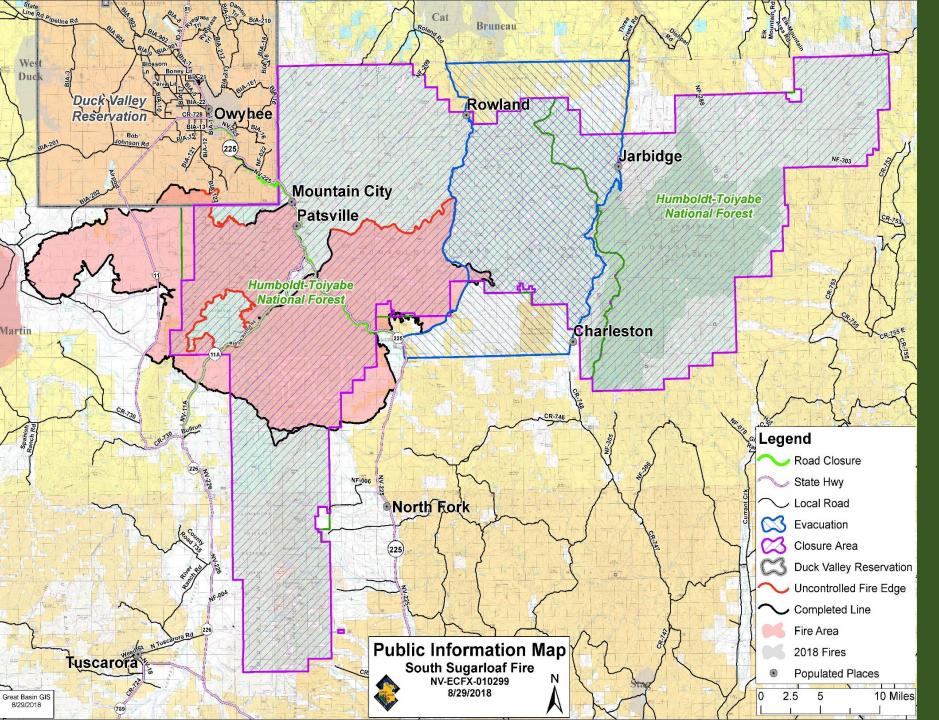


# SOUTH SUGARLOAF FIRE



### FIRE DETAILS

#### Fire Size:

- Approximately 232,906 acres
  - Bureau of Indian Affairs 4,199 ac
  - Bureau of Land Management 6,166 ac
  - U.S. Forest Service 139,610 ac
  - Private 82,910 ac

#### **Containment:**

• 93%

#### FUELS:

• Grass, Brush, and Juniper

#### Resources:

Total Personnel: 734

#### <u>Started:</u>

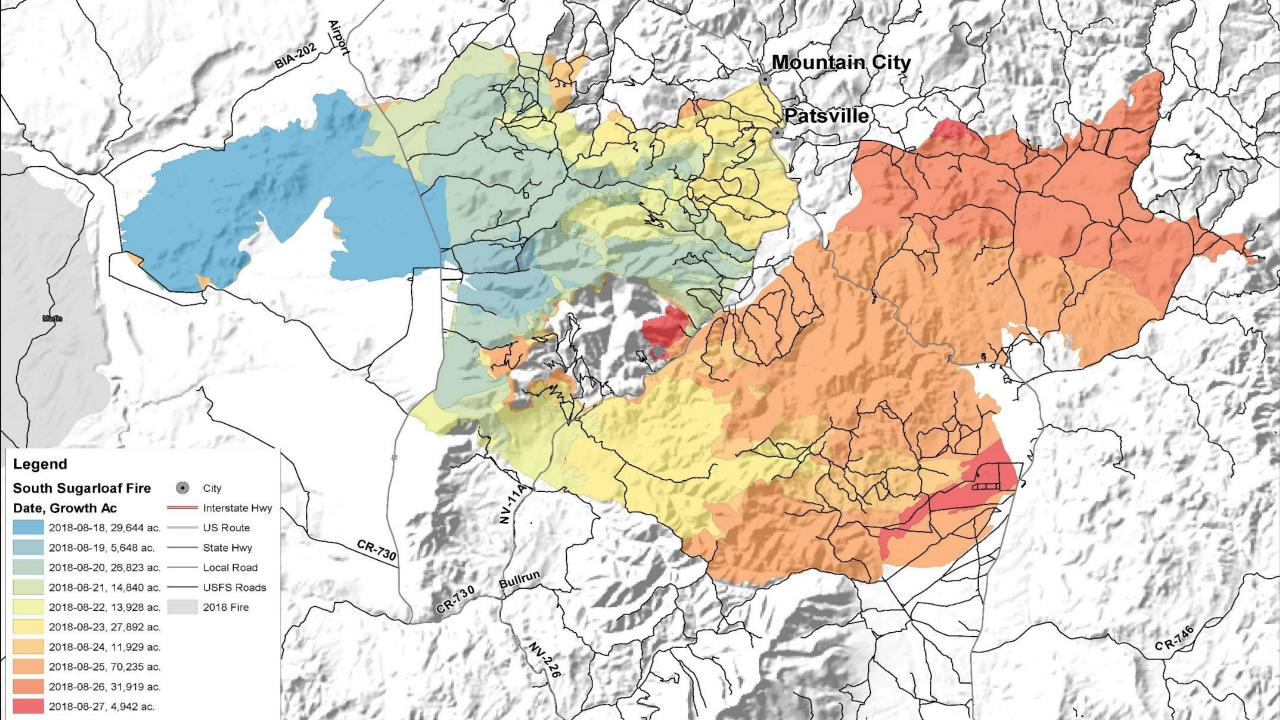
August 17, 2018

#### <u>Cause:</u>

• Lightning

#### <u>Management:</u>

• Lund Great Basin Type 1 Team



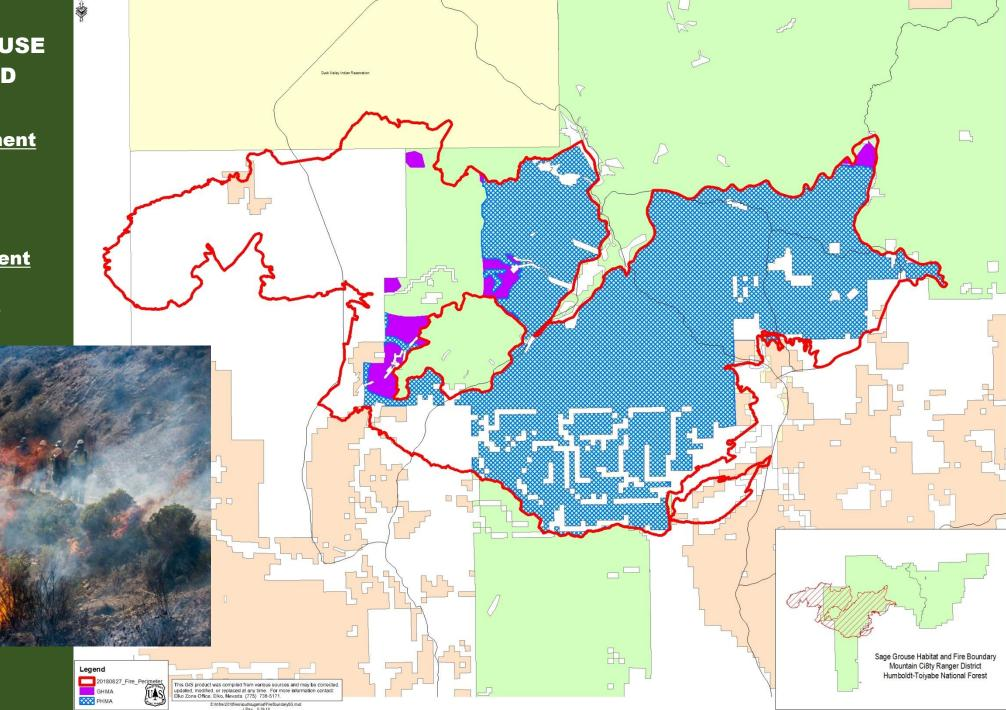
#### GREATER SAGE-GROUSE HABITAT EFFECTED


#### <u>General Habitat Management</u> <u>Areas (GHMA):</u>

• Approximately 7,089 acres

#### Priority Habitat Management Areas (PHMA):

• Approximately 136,892 acres





Satellite Imagery of South Sugarloaf Fire Taken Aug. 29, 2018

Red Represents Unburned Area Within Fire Perimeter

# AFTER THE FIRE

# **Burned Area Emergency Response (BAER)**

- Life
- Property
- Federally Listed Species
- Heritage Resources
- Native Plant Communities

## **Long-Term Restoration**

- Appropriated Funds
- Partnerships (Nevada Department of Wildlife (NDOW), Natural Resources Conservation Service (NRCS), etc.)
- Working with Permittees and Landowners
  - Alternative Allotments
  - Flexibility (Targeted Grazing)
  - Assistance from NRCS

